Agenda	Item	Number
"Perman	Tector	

Roll Call Number

Data	June	28.	2010	
Date		2.		10000

An Ordinance entitled, "AN ORDINANCE to amend the Municipal Code of the City of Des Moines, Iowa, 2000, adopted by Ordinance No. 13,827, passed June 5, 2000, and amended by Ordinance No. 13,973 passed July 23, 2001, and Ordinance No. 14,033 passed December 17, 2001, and Ordinance No. 14,428 passed April 11, 2005, and Ordinance No. 14,542 passed February 6, 2006, and Ordinance No. 14,634 passed March 12, 2007, by amending Sections 114-1468.02, 114-2942 and 114-3364, relating to traffic and vehicle regulations",

pres	en	to	d
pres	CII	u	u.

(Council Communication No. 10.391)

Moved by	that	this	ordinance	be
considered and given first vote for passage.				

FORM APPROVED:

(First of three required readings)

Katharine Massier Assistant City Attorney

Massan

COUNCIL ACTION	YEAS	NAYS	PASS	ABSENT
COWNIE				
COLEMAN				
GRIESS				
HENSLEY				
MAHAFFEY				
MEYER				
MOORE				
TOTAL				
MOTION CARRIED			A	PPROVED

Mayor

CERTIFICATE

1, DIANE RAUH, City Clerk of said City hereby certify that at a meeting of the City Council of said City of Des Moines, held on the above date, among other proceedings the above was adopted.

IN WITNESS WHEREOF, I have hereunto set my hand and affixed my seal the day and year first above written.

		City Clerl

AN ORDINANCE to amend the Municipal Code of the City of Des Moines, Iowa, 2000, adopted by Ordinance No. 13,827, passed June 5, 2000, as heretofore amended, by amending Chapter 114 Traffic & Vehicle Regulations as summarized below. The complete text of the ordinance is available in the City of Des Moines City Clerk's Office, 400 Robert D. Ray Drive, Des Moines, Iowa, or on the City of Des Moines' website at www.dmgov.org.

DES MOINES TRAFFIC REGULATION CHANGES

Amending Chapter 114 of the Municipal Code regarding traffic regulation changes as follows:

- A. Two-Sided Parking Restriction—200-400 Block of East Kenyon Avenue
- B. Reverse Parking Restriction—50th Street between Madison and Aurora Avenues
- C. Request for Traffic Signals 7th Street and Laurel Street

FORM APPROVED:

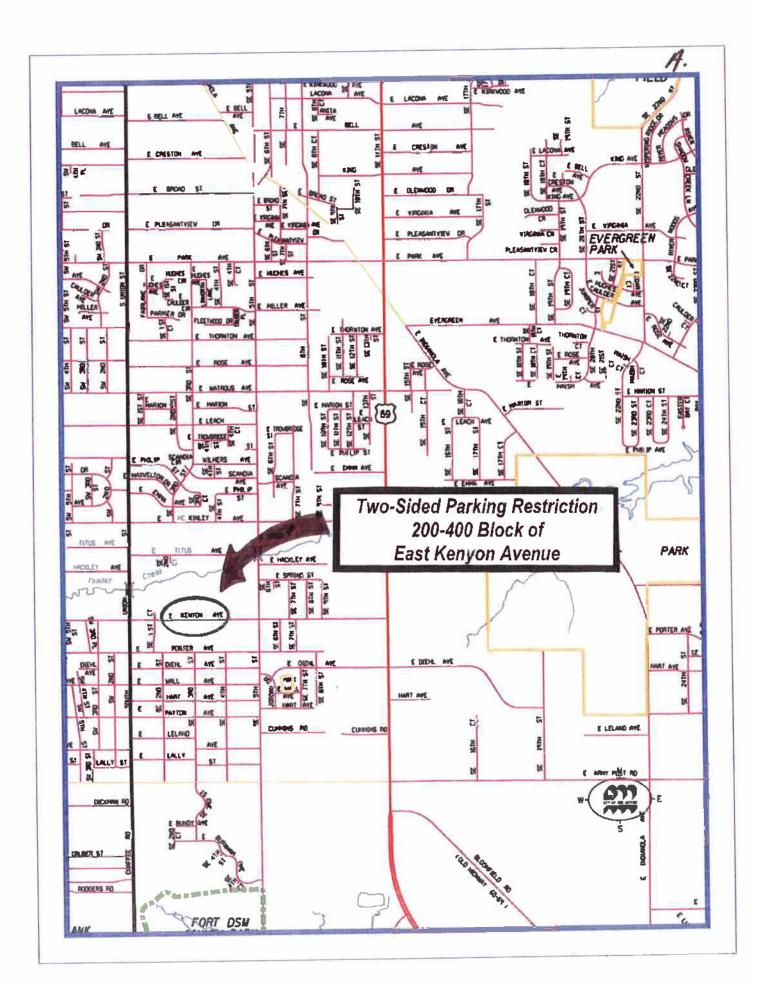
Katharine Massier, Assistant City Attorney

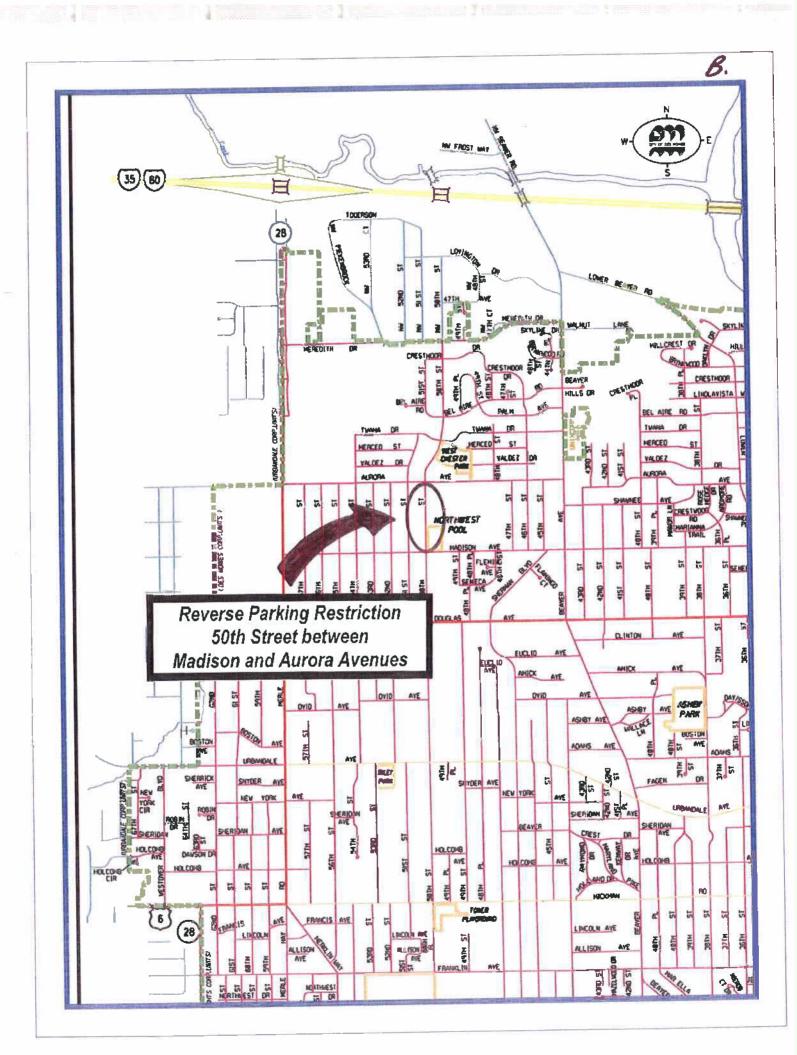
T.M. Franklin Cownie, Mayor

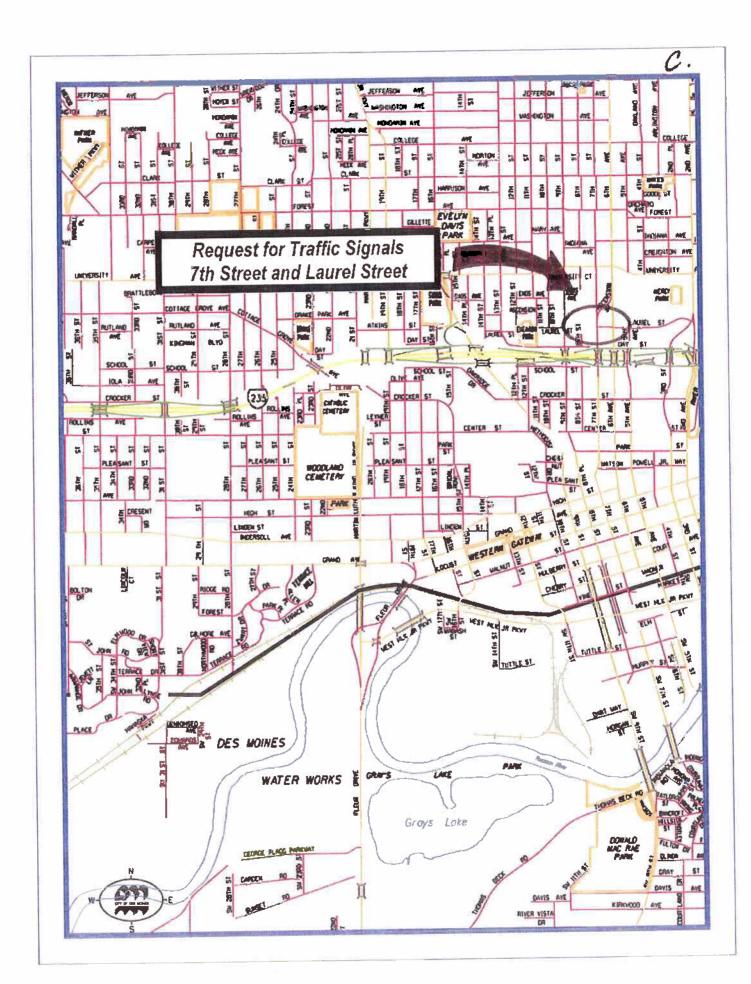
Attest:

I, Diane Rauh, City Clerk of the City of Des Moines, Iowa, hereby certify that the above and foregoing is a summary of Ordinance No. ______, passed by the City Council of said City on ______, and published as provided by law in the Business Record on ______. Authorized by Publication Order No. ______.

Diane Rauh, City Clerk







ORDINANCE	NO.	
-----------	-----	--

AN ORDINANCE to amend the Municipal Code of the City of Des Moines, Iowa, 2000, adopted by Ordinance No. 13,827, passed June 5, 2000, and amended by Ordinance No. 13,973 passed July 23, 2001, and Ordinance No. 14,033 passed December 17, 2001, and Ordinance No. 14,428 passed April 11, 2005, and Ordinance No. 14,542 passed February 6, 2006, and Ordinance No. 14,634 passed March 12, 2007, by amending Sections 114-1468.02, 114and 114-3364, relating to traffic and vehicle regulations.

Be It Ordained by the City Council of the City of Des Moines, Iowa:

Section 1. That the Municipal Code of the City of Des Moines, Iowa, 2000, adopted by Ordinance No. 13,827, passed June 5, 2000, and amended by Ordinance No. 13,973 passed July 23, 2001, and Ordinance No. 14,033 passed December 17, 2001, and Ordinance No. 14,428 passed April 11, 2005, and Ordinance No. 14,542 passed February 6, 2006, and Ordinance No. 14,634 passed March 12, 2007, is hereby amended by amending Sections 114-1468.02, 114-2942 and 114-3364, relating to traffic and vehicle regulations, as follows:

Sec. 114-1468.02. Laurel Street. Laurel Street and Sixth Avenue, traffic control signal. Laurel Street and Seventh Street, traffic control signal.

Sec. 114-2942. Fiftieth Street--Woodland Avenue to Meredith Drive. Fiftieth Street, on the east side, from Woodland Avenue to Pleasant Street, no parking any time.

Fiftieth Street, on the west side, from a point 50 feet south of Hickman Road to a point 50 feet north of Hickman Road, no

parking any time. Fiftieth Street, on the east side, from Franklin Avenue to ${\bf a}$ point 50 feet north of Madison Avenue Aurora Avenue, no parking any

Fiftieth Street, on the west side, from Urbandale Avenue to a time. point 65 feet south thereof, no parking any time.

Fiftieth Street, on the west side, from Douglas Avenue to a point 50 feet south thereof, no parking any time.

Fiftieth Street, on the west side, from Douglas Avenue to a point 50 feet south of Madison Avenue, no parking 7:00 a.m. to 6:00 p.m., Monday through Friday.

Fiftieth Street, on the west side, from Madison Avenue to a

point 50 feet south thereof, no parking any time.

Fiftieth Street, on the west side, from Madison Avenue to

Aurora Avenue, no parking any time.

Fiftieth Street, on the east side, from a point 290 feet north of Madison Avenue to a point 120 feet north thereof, no parking any

Fiftieth Street, on the east side, from a point 490 feet north of Madison Avenue to a point 120 feet north thereof, no parking any time.

Fiftieth Street, on the east side, from Aurora Avenue to a point 50 feet south thereof, no parking any time.

Fiftieth Street, on the east side, from Aurora Avenue to a

point 100 feet north thereof, no parking any time.

Fiftieth Street, on the east side, from a point 50 feet south of Bel-Aire Road to a point 50 feet north of Bel-Aire Road, no parking any time.

Fiftieth Street, on the west side, from Aurora Avenue to

Meredith Drive, no parking any time.

Sec. 114-3364. East Kenyon Avenue--South Union Street to Southeast Thirty-second Street.

East Kenyon Avenue, on the north side, from South Union Street

to Southeast Seventh Street, no parking any time.

East Kenyon Avenue, on the south side, from South Union to a point 60 feet east thereof, no parking any time.

East Kenyon Avenue, on the south side, from a point 600 feet east of Southeast First Court to a point 725 feet east thereof, no parking any time.

East Kenyon Avenue, on the south side, from Southeast Fifth Street to a point 100 feet east thereof, no parking any time.

East Kenyon Avenue, on the north side, from Southeast Seventh

Street to Southeast Ninth Street, no stopping or standing.

East Kenyon Avenue, on the north side, from Southeast Ninth Street to Southeast Fourteenth Street, no parking any time.

East Kenyon Avenue, on the south side, from a point 150 feet east of Southeast Eighth Street to Southeast Ninth Street, no stopping or standing.

East Kenyon Avenue, on the north side, from Southeast Fourteenth Street to a point 50 feet west thereof, no parking any

time. East Kenyon Avenue, on the south side, from Southeast Fourteenth Street to a point 100 feet west thereof, no parking any

East Kenyon Avenue, on the south side, from Southeast Twentyeighth Street to Southeast Thirty-first Street, no parking any

East Kenyon Avenue, on the north side, form Southeast Thirtytime. second Street west to and including the cul-de-sac, no parking any time.

Sec. 2. This ordinance shall be in full force and effect from and after its passage and publication as provided by law. FORM APPROVED:

Katharine Massier Assistant City Attorney