

Agenda Item Number

Date August 24, 2015

An Ordinance entitled, "AN ORDINANCE to amend the Municipal Code of the City of Des Moines, Iowa, 2000, adopted by Ordinance No. 13,827, passed June 5, 2000, as heretofore amended, by amending Sections 114-1601, 114-1602, 114-1603, 114-1626, 114-1639, 114-1647, 114-1664, 114-1667, 114-1674, 114-1679, 114-1680, 114-1702, 114-1711, 114-1748 and 114-2898, by repealing Sections 114-1600, 114-1604, 114-1621, 114-1622, 114-1624, 114-1625, 114-1628.05, 114-1631, 114-1652.01, 114-1666, 114-1711.02, 114-1721.05, 114-1725, 114-1726, 114-1730, 114-1732, 114-1733, 114,1734, 114-1747 and 114-1751, and by adding and enacting new Sections 114-1641.01, 114-1687.01, 114-1727.02, 114-1729.03 and 114-3569.01, relating to snow routes",

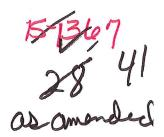
which was considered and voted upon for the first time under Roll Call No. 15-<u>1279</u> of July 27, 2015, and considered and voted upon for the second time under Roll Call No. 15-<u>1367</u> of August 10, 2015, again presented.

Moved by ______ that this ordinance do now pass.

ORDINANCE NO.

COUNCIL ACTION	YEAS	NAYS	PASS	ABSENT	CERTIFICATE				
COWNIE									
COLEMAN					I, DIANE RAUH, City Clerk of said City here				
GATTO					certify that at a meeting of the City Council of sa City of Des Moines, held on the above date, amo				
GRAY					other proceedings the above was adopted.				
HENSLEY									
MAHAFFEY					IN WITNESS WHEREOF, I have hereunto set m				
MOORE					hand and affixed my seal the day and year first above written.				
TOTAL									
MOTION CARRIED			AP	PROVED					
Mayor		Mayor	City Clerk						

ORDINANCE NO.



AN ORDINANCE to amend the Municipal Code of the City of Des Moines, Iowa, 2000, adopted by Ordinance No. 13,827, passed June 5, 2000, as heretofore amended, by amending Sections 114-1601, 114-1602, 114-1603, 114-1626, 114-1639, 114-1647, 114-1656, 114-1664, 114-1667, 114-1674, 114-1679, 114-1680, 114-1702, 114-1711, 114-1748 and 114-2898, by repealing Sections 114-1600, 114-1604, 114-1618.5, 114-1621, 114-1622, 114-1623, 114-1624, 114-1625, 114-1628.05, 114,-1629, 114-1631, 114-1652.01, 114-1666, 114-1711.02, 114-1721.05, 114-1725, 114-1726, 114-1730, 114-1732, 114-1733, 114-1734, 114-1747 and 114-1751, and by adding and enacting new Sections 114-1641.01, 114-1687.01, 114-1727.02, 114-1729.03 and 114-3569.01, relating to snow routes.

Be It Ordained by the City Council of the City of Des Moines, Iowa:

Section 1. That the Municipal Code of the City of Des Moines, Iowa, 2000, adopted by Ordinance No. 13,827, passed June 5, 2000, as heretofore amended, is hereby amended by amending Sections 114-1601, 114-1602, 114-1603, 114-1626, 114-1639, 114-1647, 114-1656, 114-1664, 114-1667, 114-1674, 114-1679, 114-1680, 114-1702, 114-1711, 114-1748 and 114-2898, by repealing Sections 114-1600, 114-1604, 114-1618.5, 114-1621, 114-1622, 114-1623, 114-1624, 114-1625, 114-1628.05, 114-1629, 114-1631, 114-1652.01, 114-1666, 114-1711.02, 114-1721.05, 114-1725, 114-1726, 114-1730, 114-1732, 114-1733, 114-1734, 114-1747 and 114-1751, and by adding and enacting new Sections 114-1641.01, 114-1687.01, 114-1727.02, 114-1729.03 and 114-3569.01, relating to snow routes as follows:

Sec. 114-1600. East Tenth Street. Repealed by Ord. No. 15,---.

East Tenth Street, from East Seneca Avenue to East Aurora Avenue.

Sec. 114-1601. Twelfth Street.

Twelfth Street, from Madison Avenue to Aurora Avenue. Twelfth Street, from High Street to Woodland Avenue. Twelfth Street, from Center Street to Keosauqua Way.

Sec. 114-1602. East Twelfth Street.

East Twelfth Street, from East Walnut Street to East-University Grand Avenue.

Sec. 114-1603. Thirteenth Street.

Thirteenth Street, from-Day Street University Avenue to Chautauqua Parkway Jefferson Street.

Sec. 114-1604. East Thirteenth Street Repealed by Ord. No. 15,---.

East Thirteenth Street, from East Grand Avenue to East Walnut Street.

Sec. 114-1618.5. East Twenty-third Street Repealed by Ord. No. 15,---.

East Twenty-third Street, from Easton Boulevard to Frederick M. Hubbell Avenue.

Sec. 114-1621. Southwest Twenty-third Street Repealed by Ord. No. 15, ----.

Sec. 114-1622. Twenty-fourth Street Repealed by Ord. No. 15,---.

Sec. 114-1623. East Twenty-fourth Street Repealed by Ord. No. 15,---.

East Twenty-fourth Street, from Easton Boulevard to Guthrie-Avenue.

Sec. 114-1624. Twenty-fifth Street Repealed by Ord. No. 15,---.

Sec. 114-1625. East Twenty-fifth Street Repealed by Ord. No. 15, ----.

East Twenty-fifth Street, from East Douglas Avenue to East Aurora Avenue.

Sec. 114-1626. Southeast Twenty-fifth Court.

Southeast Twenty-fifth Court, from Scott Street to <u>Maury Street East Martin Luther King Jr</u> Parkway.

Sec. 114-1628.05. Twenty-seventh Street Repealed by Ord. No. 15,---.

Twenty-seventh Street, from Clark Street to Forest Avenue.

Sec. 114-1629. Twenty-eighth Street Repealed by Ord. No. 15,---.

Twenty-eighth Street, from Grand Avenue to University Avenue.

Sec. 114-1631.-Southeast Twenty-eighth Street Repealed by Ord. No. 15,---.

------ Southeast Twenty-eighth Street, from East Market Street to Maury Street.

Sec. 114-1639. Thirty-fourth Street.

Thirty-fourth Street, from University Avenue to Urbandale Franklin Avenue.

Sec. 114-1641.01. Southeast Thirty-sixth Street.

Southeast Thirty-sixth Street, from Easter Lake Drive to East Army Post Road.

Sec. 114-1647. Fiftieth Street.

Fiftieth Street, from Aurora Avenue to Madison Avenue north eity limits.

Sec. 114-1652.01. Allison Avenue Repealed by Ord. No. 15,---.

- Allison Avenue, from Chautauqua Parkway to Sixteenth Street.

Sec. 114-1656. East Aurora Avenue.

<u>East Aurora Avenue, from East Tenth Street to East Fourteenth Street.</u> East Aurora Avenue, from East Twenty-fifth Street to East Twenty-ninth Street.

Sec. 114-1664. Center Street.

Center Street, from Second Avenue to Third Street. Center Street, from Fifth Avenue to Keosauqua Way. Center Street, from Twelfth Fifteenth Street to Nineteenth Street. Center Street, from Twenty fifth Street to Thirty-first Street.

Sec. 114-1666.-Chautauqua Parkway Repealed by Ord. No. 15,---.

Chautauqua Parkway, from Thirteenth Street to Allison Avenue.

Sec. 114-1667. Clark Street.

<u>Clark Street, from Thirteenth Street to Twenty-seventh Street.</u> Clark Street, from Thirtieth Street to Thirty-fourth Street.

Sec. 114-1674. Day Street.

Day Street, from Sixth Avenue to Seventh Street. Day Street, from Ninth Street to Thirteenth Street.

Sec. 114-1679. East Douglas Avenue.

East Douglas Avenue, from East Twenty-fifthsixth Street to East Twenty-sixthninth Street. East Douglas Avenue, from Avenue Frederick M. Hubbell to east city limits.

15-136

Sec. 114-1680. Easter Lake Drive.

Easter Lake Drive, from Indianola Avenue to Southeast Thirty-fourthsixth Street.

114-1687.01. Gannett Avenue.

Gannett Avenue, from Southwest Twenty-eighth Street to Southwest Thirty-fourth Street.

Sec. 114-1702. Jefferson Avenue.

Jefferson Avenue, from Ninth Thirteenth Street to Sixteenth Street.

Sec. 114-1711. Madison Avenue.

Madison Avenue, from <u>Second Avenue Eleventh Street</u> to Twelfth Street. Madison Avenue, from Lower Beaver Road to <u>Merle Hay Road Fiftieth Street</u>.

Sec. 114-1711.02. East Market Street Repealed by Ord. No. 15,----

East Market Street, from Southeast Eighteenth Street to Southeast Twenty-eighth Street.

Sec. 114-1721.05. East Ovid Avenue Repealed by Ord. No. 15,---.

East Ovid Avenue, from Delaware Avenue to just west of Interstate 235 (Des Moines Freeway).

Sec. 114-1725. Payne Road Repealed by Ord. No. 15,---.

------ Payne Road, from Martin Luther King Jr Parkway to Thirtieth Street.

Sec. 114-1726. East Payton Avenue Repealed by Ord. No. 15, ----.

East Payton Avenue, from South Union Street to Southeast Fifth Street.

Sec. 114-1727.02. East Pine Avenue.

East Pine Avenue. from Indianola Avenue to Three Lakes Parkway.

Sec. 114-1729.03. Rittenhouse Street.

Rittenhouse Street, from Fleur Drive to Southwest Twenty-eighth Street.

Sec. 114-1730. East Rose Avenue Repealed by Ord. No. 15,---.

East Rose Avenue, from Southeast Twenty-second Street to Southeast Twenty-third Street.

Sec. 114-1732. East Seneca Avenue Repealed by Ord. No. 15,---.

East Seneca Avenue, from East Tenth Street to East Fourteenth Street.

Sec. 114-1733. Shawnee Avenue Repealed by Ord. No. 15,---.

Shawnee Avenue, from First Street to Second Avenue.

Sec. 114-1734. East Shawnee Avenue Repealed by Ord. No. 15,---.

East Shawnee Avenue, from First Street to Cornell Street.

Sec. 114-1747. Westover Boulevard Repealed by Ord. No. 15,---.

Westover Boulevard, from Hickman Road to Urbandale Avenue.

Sec. 114-1748. Woodland Avenue.

Woodland Avenue, from Twelfth Street to Twenty-fifth Street Thirty-first Street.

Sec. 114-1751.-Wright Street Repealed by Ord. No. 15,---.

Wright Street, from Hull Avenue to East Euclid Avenue.

Sec. 114-2898. Southeast Thirty-sixth Street--East Court Avenue to Vandalia Road.

Southeast Thirty-sixth Street, on the west side, from Laurel Hill Road to Scott Avenue, no parking any time.

Southeast Thirty-sixth Street, on both sides, from Vandalia Road to a point 35 feet north thereof, no parking any time.

Southeast Thirty-sixth Street, on both sides, from Easter Lake Drive to East Army Post Road, no parking any time.

Sec. 114-3569.01. East Pine Avenue.

East Pine Avenue, on both sides, from Indianola Avenue to Three Lakes Parkway, no parking any time.

Section 2. This ordinance shall be in full force and effect from and after its passage and

publication as provided by law.

FORM APPROVED:

~ 10, Donate

Ann DiDonato Assistant City Attorney

15-1367
Roll Call Number
15-1274

Agenda Item Number

Date July 27, 2015

An Ordinance entitled, "AN ORDINANCE to amend the Municipal Code of the City of Des Moines, Iowa, 2000, adopted by Ordinance No. 13,827, passed June 5, 2000, as heretofore amended, by amending Sections 114-1601, 114-1602, 114-1603, 114-1626, 114-1639, 114-1647, 114-1664, 114-1667, 114-1674, 114-1679, 114-1680, 114-1702, 114-1711, 114-1748 and 114-2898, by repealing Sections 114-1600, 114-1604, 114-1621, 114-1622, 114-1624, 114-1625, 114-1628.05, 114-1631, 114-1652.01, 114-1666, 114-1711.02, 114-1721.05, 114-1725, 114-1726, 114-1730, 114-1732, 114-1733, 114,1734, 114-1747 and 114-1751, and by adding and enacting new Sections 114-1641.01, 114-1687.01, 114-1727.02, 114-1729.03 and 114-3569.01, relating to snow routes",

presented.

Moved by

Moved by <u>MODE</u> that this ordinance be considered and given first vote for passage; refer to the City Manager for review and recommendation regarding adding Guthrie Avenue between Hubbell and E. 29th Street as a snow route.

FORM APPROVED:

Katharine Massier Assistant City Attorney

(First of three required readings)

(Council Communication No

COUNCIL ACTION	YEAS	NAYS.	PASS	ABSENT
COWNIE ·	-			
COLEMAN	-			
GATTO	-	•		
GRAY	-			
HENSLEY	-			
MAHAFFEY	-			
MOORE	-	—	•	
TOTAL	7			
MOTION CARRIED APPROVED				
Am				
. Ill. Raw	A Bann	1 An		

CERTIFICATE

I, DIANE RAUH, City Clerk of said City hereby certify that at a meeting of the City Council of said City of Des Moines, held on the above date, among other proceedings the above was adopted.

IN WITNESS WHEREOF, I have hereunto set my hand and affixed my seal the day and year first above written.

City Clerk

15-1367 28



Date:	July 27, 2015
Agenda Item No.	40
Roll Call No.	[]
Communication No.	<u>15-399</u>
Submitted by:	Jonathan A. Gano,
	Public Works Director

AGENDA HEADING:

Amending Chapter 114 of the Municipal Code regarding traffic regulation changes to Snow Routes to reflect DART bus routes.

SYNOPSIS:

During snow and ice control operations, Public Works first plows hospital access routes, followed by snow routes, then to residential routes. Snow routes are planned to provide access to residents within a few blocks of their driveway. They are determined by the following criteria;

- On Federal Aid Eligible (FAE) streets identified as "Collectors" or "Arterials";
- On streets with Des Moines Area Rapid Transit (DART) routes; and
- Within approximately four (4) blocks of a residence.

These changes will update the snow routes to reflect the current DART routes and new development on the southeast side of the City.

FISCAL IMPACT: NONE

ADDITIONAL INFORMATION:

Reason for change in parentheses. Remove:

- 1. East 10th Street from E Seneca Avenue to E. Aurora Avenue (no longer a DART bus route)
- 2. 12th Street from Center Street to Keosauqua Way (no longer a DART bus route)
- 3. East 13th Street from E Grand Avenue to E. Walnut Ave
- 4. SW 23rd Street from Bell Avenue to Park Avenue (no longer a DART bus route)
- 5. 24th Street from Cottage Grove Avenue to University Avenue (no longer a DART bus route)
- 6. 25th Street from Woodland Avenue to Center Street (no longer a DART bus route)
- 7. 25th Street from Cottage Grove Avenue to University Avenue (no longer a DART bus route)
- 8. East 25th Street from E. Douglas Avenue to E Aurora Avenue (no longer a DART bus route)
- 9. 27th Street from Clark Street to Forest Avenue (no longer a DART bus route)
- 10. SE 28th Street from E Market Street to Maury Street (no longer a DART bus route)
- 11. Allison Avenue from Chautauqua Parkway to 16th Street (no longer a DART bus route)
- 12. Center Street from 25th Street to 31st Street (no longer a DART bus route)
- 13. Chautauqua Parkway from 13th Street to Allison Avenue (no longer a DART bus route)
- 14. Clark Street from 13th Street to 27th Street (no longer a DART bus route)
- 15. Day Street from 9th Street to 13th Street (no longer a DART bus route)
- 16. E Market Street from SE 18th Street to SE 28th Street (no longer a DART bus route)

Council Communication No. 15-399 Page 2 of 2

17. E Ovid Avenue from Delaware Avenue to West of I-235 (no longer a DART bus route)

18. Payne Road from MLK Jr Parkway to 13th Street (no longer a DART bus route)

19. E Payton Avenue from South Union Street to SW 5th Street (no longer a DART bus route)

20. E Rose Avenue from SE 22nd Street to SE 23rd Street (no longer a DART bus route)

21. E Seneca Avenue from E 10th Street to E 14th Street (no longer a DART bus route)

22. Shawnee Avenue from 1st Street to 2nd Street (no longer a DART bus route)

23. E Shawnee Avenue from 1st Street to Cornell Street (no longer a DART bus route)

24. Westover Boulevard from Hickman Road to Urbandale Avenue (no longer a DART bus route)

25. Wright Street from Hull Avenue to E Euclid Avenue. (no longer a DART bus route)

Add:

26. 50th Street from Madison Avenue to Aurora Avenue (DART bus route)

27. Easter Lake Drive from SE 34th Street to SE 36th Street (Collector Street)

28. SE 36th Street from Easter Lake Drive to E Army Post Road (Collector Street)

29. E Pine Avenue from Indianola Avenue to Three Lakes Parkway (within 4 block of residences)

30. Gannett Avenue from SW 34th Street to SW 28th Street (DART bus route)

31. Rittenhouse Street from SW 28th Street to Fleur Drive (DART bus route)

Alter {*previous limits*};

- 32. E 12th Street from E Walnut Street to E Grand Avenue {*E. University Avenue*} (included in Capital Complex Maintenance Agreement)
- 33. 13th Street from University Avenue {Day Street} to Jefferson Street {*Chautauqua Parkway*} (no longer a DART bus route)
- 34. SE 25th Court from Scott Avenue to E MLK Jr Parkway {*Maury Street*} (no longer a DART bus route)
- 35. 34th Street from University Avenue to Franklin Avenue {*Urbandale Avenue*} (no longer a DART bus route)
- 36. Center Street from 15th Street {12th Street} to 19th Street (no longer a DART bus route)
- 37. E Douglas Avenue from E 26^{th} Street $\{E\ 25^{\text{th}}\ 5treet\}$ to $E\ 29^{\text{th}}\ 5treet$ (no longer a DART bus route)

38. Jefferson Avenue from 13th Street {9th Street} to 16th Street (no longer a DART bus route)

- 39. Madison Avenue from 11th Street { 2^{nd} Avenue} to 12th Street (no longer a DART bus route)
- 40. Madison Avenue from Lower Beaver Road to 50th Street {*Merle Hay Road*} (no longer a DART bus route)
- 41. Woodland Avenue from 12th Street to MLK Jr Parkway {25th Street} (no longer a DART bus route)

PREVIOUS COUNCIL ACTION(S): NONE

BOARD/COMMISSION ACTION(S): NONE

ANTICIPATED ACTIONS AND FUTURE COMMITMENTS: NONE

For more information on this and other agenda items, please call the City Clerk's Office at 515-283-4209 or visit the Clerk's Office on the first floor of City Hall, 400 Robert D. Ray Drive. Council agendas are available to the public at the City Clerk's Office on Thursday afternoon preceding Monday's Council meeting. Citizens can also request to receive meeting notices and agendas by email by calling the Clerk's Office or sending their request via email to cityclerk@dmgov.org.

ORDINANCE NO.

AN ORDINANCE to amend the Municipal Code of the City of Des Moines, Iowa, 2000, adopted by Ordinance No. 13,827, passed June 5, 2000, as heretofore amended, by amending Sections 114-1601, 114-1602, 114-1603, 114-1626, 114-1639, 114-1647, 114-1664, 114-1667, 114-1674, 114-1679, 114-1680, 114-1702, 114-1711, 114-1748 and 114-2898, by repealing Sections 114-1600, 114-1604, 114-1621, 114-1622, 114-1624, 114-1625, 114-1628.05, 114-1631, 114-1652.01, 114-1666, 114-1711.02, 114-1721.05, 114-1725, 114-1726, 114-1730, 114-1732, 114-1733, 114,1734, 114-1747 and 114-1751, and by adding and enacting new Sections 114-1641.01, 114-1687.01, 114-1727.02, 114-1729.03 and 114-3569.01, relating to snow routes.

15-1367

Be It Ordained by the City Council of the City of Des Moines, Iowa:

Section 1. That the Municipal Code of the City of Des Moines, Iowa, 2000, adopted by Ordinance No. 13,827, passed June 5, 2000, as heretofore amended, is hereby amended by amending Sections 114-1601, 114-1602, 114-1603, 114-1626, 114-1639, 114-1647, 114-1664, 114-1667, 114-1674, 114-1679, 114-1680, 114-1702, 114-1711, 114-1748 and 114-2898, by repealing Sections 114-1600, 114-1604, 114-1621, 114-1622, 114-1624, 114-1625, 114-1628.05, 114-1631, 114-1652.01, 114-1666, 114-1711.02, 114-1721.05, 114-1725, 114-1726, 114-1730, 114-1732, 114-1733, 114,1734, 114-1747 and 114-1751, and by adding and enacting new Sections 114-1641.01, 114-1687.01, 114-1727.02, 114-1729.03 and 114-3569.01, relating to snow routes as follows:

Sec. 114-1600. East Tenth Street. Repealed by Ord. No. 15,----

East Tenth Street, from East Seneca Avenue to East Aurora Avenue.

Sec. 114-1601. Twelfth Street.

Twelfth Street, from Madison Avenue to Aurora Avenue. Twelfth Street, from High Street to Woodland Avenue. Twelfth Street, from Center Street to Keosauqua Way.

Sec. 114-1602. East Twelfth Street.

East Twelfth Street, from East Walnut Street to East-University Grand Avenue.

Sec. 114-1603. Thirteenth Street.

Thirteenth Street, from Day Street University Avenue to Chautauqua Parkway Jefferson Street.

Sec. 114-1604. East Thirteenth Street Repealed by Ord. No. 15,---.

East Thirteenth Street, from East Grand Avenue to East Walnut Street.

Sec. 114-1621. Southwest Twenty-third Street Repealed by Ord. No. 15, -----

Southwest Twenty third Street, from Bell Avenue to Park Avenue.

Sec. 114-1622. Twenty-fourth Street Repealed by Ord. No. 15,---.

Twenty-fourth Street, from Cottage Grove Avenue to University Avenue.

Sec. 114-1624. Twenty-fifth Street Repealed by Ord. No. 15,---.

Twenty-fifth Street, from Woodland Avenue to Center Street. Twenty-fifth Street, from Cottage Grove Avenue to University Avenue.

Sec. 114-1625. East Twenty-fifth Street Repealed by Ord. No. 15,---.

Sec. 114-1626. Southeast Twenty-fifth Court.

Southeast Twenty-fifth Court, from Scott Street to <u>Maury Street East Martin Luther King Jr</u> <u>Parkway</u>.

Sec. 114-1628.05. Twenty-seventh Street Repealed by Ord. No. 15,----

Twenty-seventh Street, from Clark Street to Forest Avenue.

Sec. 114-1631. Southeast Twenty-eighth Street Repealed by Ord. No. 15,----.

Southeast Twenty eighth Street, from East Market Street to Maury Street.

Sec. 114-1639. Thirty-fourth Street.

Thirty-fourth Street, from University Avenue to-Urbandale Franklin Avenue.

15-1367

Sec. 114-1641.01. Southeast Thirty-sixth Street.

Southeast Thirty-sixth Street, from Easter Lake Drive to East Army Post Road.

Sec. 114-1647. Fiftieth Street.

Fiftieth Street, from Aurora Madison Avenue to north city limits.

Sec. 114-1652.01. Allison Avenue Repealed by Ord. No. 15,---.

Allison Avenue, from Chautauqua Parkway to Sixteenth Street.

Sec. 114-1664. Center Street.

Center Street, from Second Avenue to Third Street. Center Street, from Fifth Avenue to Keosauqua Way. Center Street, from Twelfth Fifteenth Street to Nineteenth Street. - Center Street, from Twenty-fifth Street to Thirty-first Street.

Sec. 114-1666. Chautauqua Parkway Repealed by Ord. No. 15,---.

Chautauqua Parkway, from Thirteenth Street to Allison Avenue.

Sec. 114-1667. Clark Street.

Clark Street, from Thirteenth Street to Twenty seventh Street. Clark Street, from Thirtieth Street to Thirty-fourth Street.

Sec. 114-1674. Day Street.

Day Street, from Sixth Avenue to Seventh Street. Day Street, from Ninth Street to Thirteenth Street.

Sec. 114-1679. East Douglas Avenue.

East Douglas Avenue, from East Twenty-fifthsixth Street to East Twenty-sixthninth Street. East Douglas Avenue, from Avenue Frederick M. Hubbell to east city limits.

Sec. 114-1680. Easter Lake Drive.

Easter Lake Drive, from Indianola Avenue to Southeast Thirty-fourthsixth Street.

114-1687.01. Gannett Avenue.

Gannett Avenue, from Southwest Twenty-eighth Street to Southwest Thirty-fourth Street.

Sec. 114-1702. Jefferson Avenue.

Jefferson Avenue, from Ninth Thirteenth Street to Sixteenth Street.

Sec. 114-1711. Madison Avenue.

Madison Avenue, from Second Avenue <u>Eleventh Street</u> to Twelfth Street. Madison Avenue, from Lower Beaver Road to <u>Merle Hay Road Fiftieth Street</u>.

Sec. 114-1711.02. East Market Street Repealed by Ord. No. 15,---.

East Market Street, from Southeast Eighteenth Street to Southeast Twenty-eighth Street.

Sec. 114-1721.05. East Ovid Avenue Repealed by Ord. No. 15,---.

East Ovid Avenue, from Delaware Avenue to just west of Interstate 235 (Des Moines Freeway).

Sec. 114-1725. Payne Road Repealed by Ord. No. 15,---.

Payne Road, from Martin Luther King Jr Parkway to Thirtieth Street.

Sec. 114-1726. East Payton Avenue Repealed by Ord. No. 15,----

East Payton Avenue, from South Union Street to Southeast Fifth Street.

Sec. 114-1727.02. East Pine Avenue.

East Pine Avenue, from Indianola Avenue to Three Lakes Parkway.

Sec. 114-1729.03. Rittenhouse Street.

Rittenhouse Street, from Fleur Drive to Southwest Twenty-eighth Street.

Sec. 114-1730. East Rose Avenue Repealed by Ord. No. 15,---.

East Rose Avenue, from Southeast Twenty-second Street to Southeast Twenty-third Street.

Sec. 114-1732. East Seneca Avenue Repealed by Ord. No. 15,---.

- East Seneca Avenue, from East Tenth Street to East Fourteenth Street.

15-1367 HB

Sec. 114-1733. Shawnee Avenue Repealed by Ord. No. 15,---.

Shawnee Avenue, from First Street to Second Avenue.

Sec. 114-1734. East Shawnee Avenue Repealed by Ord. No. 15,---.

East Shawnee Avenue, from First Street to Cornell Street.

Sec. 114-1747. Westover Boulevard Repealed by Ord. No. 15,---.

Westover Boulevard, from Hickman Road to Urbandale Avenue.

Sec. 114-1748. Woodland Avenue.

Woodland Avenue, from Twelfth Street to Twenty-fifth Street Martin Luther King Jr Parkway.

Sec. 114-1751. Wright Street Repealed by Ord. No. 15, ----.

Wright Street, from Hull Avenue to East Euclid Avenue.

Sec. 114-2898. Southeast Thirty-sixth Street--East Court Avenue to Vandalia Road.

Southeast Thirty-sixth Street, on the west side, from Laurel Hill Road to Scott Avenue, no parking any time.

Southeast Thirty-sixth Street, on both sides, from Vandalia Road to a point 35 feet north thereof, no parking any time.

Southeast Thirty-sixth Street, on both sides, from Easter Lake Drive to East Army Post Road, no parking any time.

Sec. 114-3569.01. East Pine Avenue.

East Pine Avenue, on both sides, from Indianola Avenue to Three Lakes Parkway, no parking any time.

Section 2. This ordinance shall be in full force and effect from and after its passage and

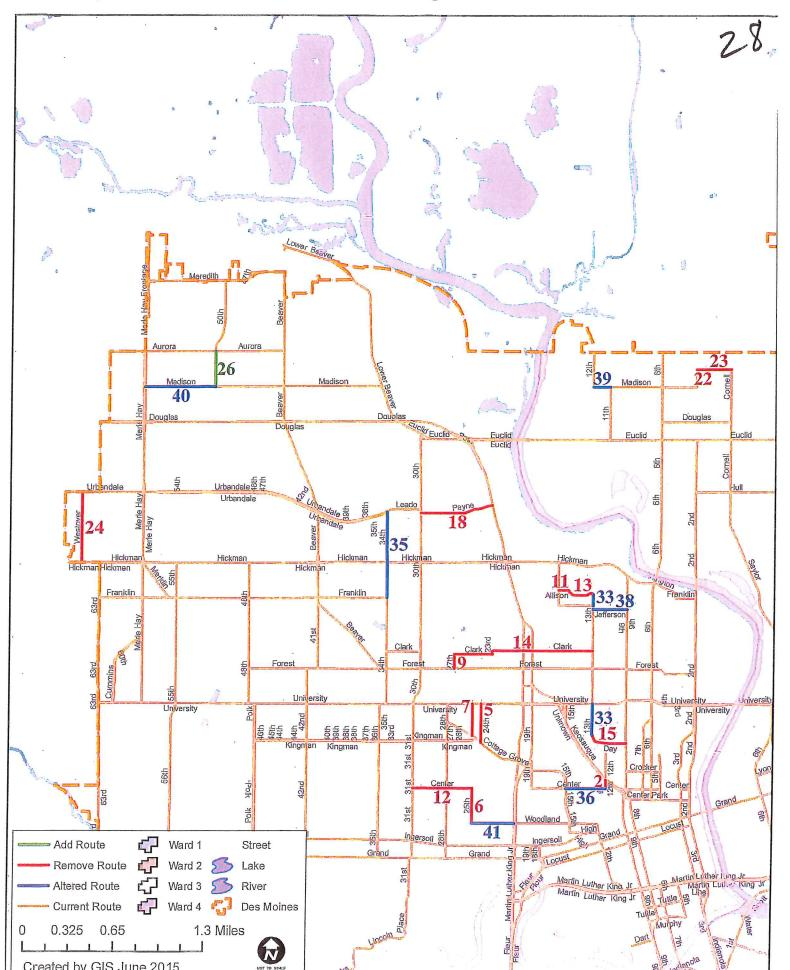
publication as provided by law.

FORM APPROVED:

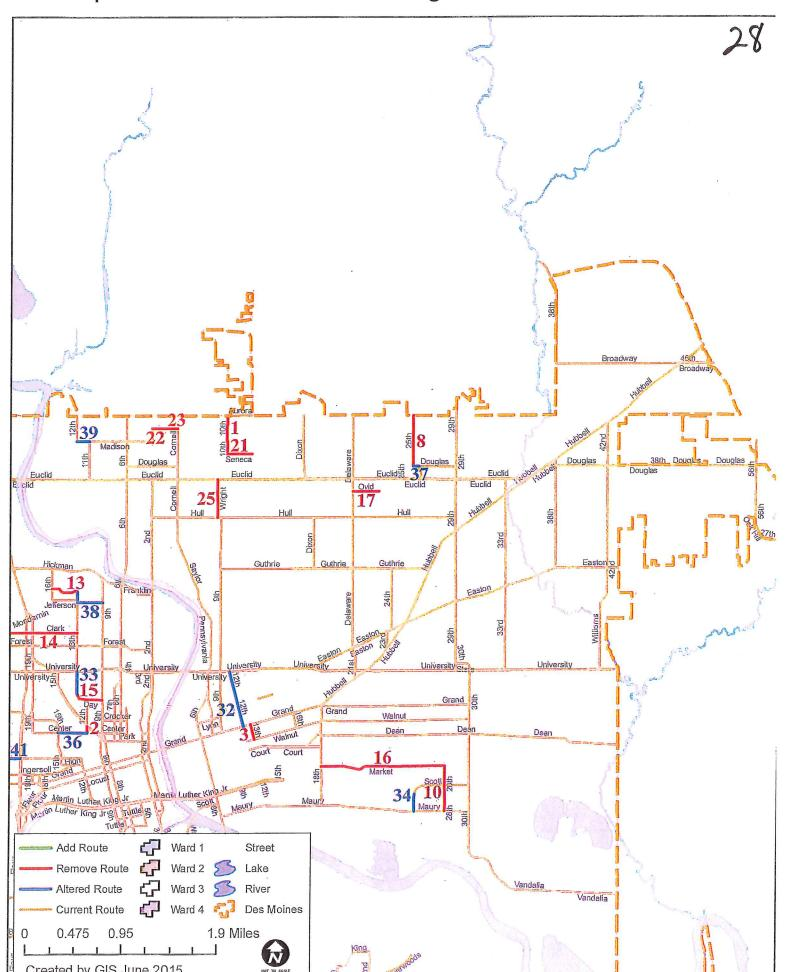
hissar

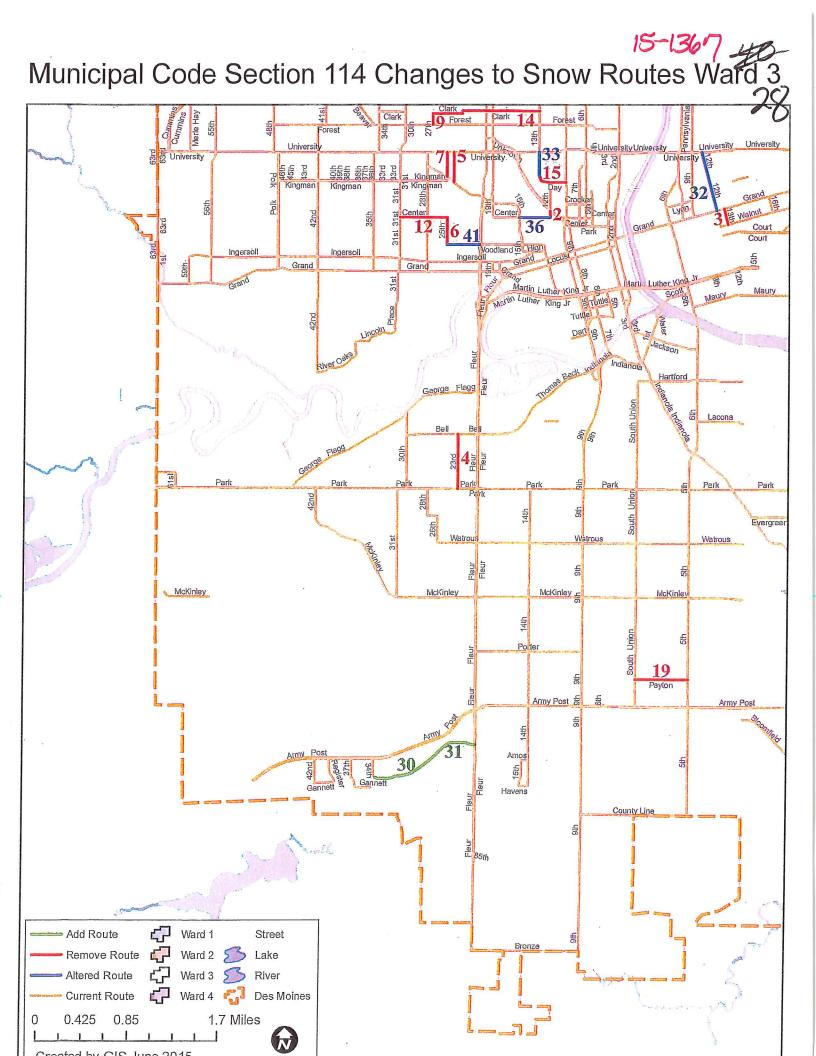
Katharine Massier Assistant City Attorney

18-1367 #0-Municipal Code Section 114 Changes to Snow Routes Ward 1



Municipal Code Section 114 Changes to Snow Routes Ward 2





۲<u>5-13</u> Municipal Code Section 114 Changes to Snow Routes Ward 4

