*	Roll Call Number	Agenda Item	Number
Date	e May 21, 2018		
	ABATEMENT OF PUBLIC NUISA	SANCE AT 1816 FRANCIS AVENUE	
	WHEREAS, the property located at 1816 inspected by representatives of the City of Des Moi its present condition constitutes not only a menace to and	oines who determined that the main struct	ure in
	WHEREAS, the Titleholder, Jim Omundso repair or demolish the main structure and as of this		igo to
	NOW THEREFORE, BE IT RESOLVED BY THE MOINES, IOWA:	HE CITY COUNCIL OF THE CITY OF	DES
	The main structure on the real estate legally PARK ADDITION TO NORTH DES MOINES, no of Des Moines, Iowa, and locally known as 1816 Fr public nuisance;	now included in and forming a part of the	e City
	The City Legal Department is hereby author a decree ordering the abatement of the public nuisa nuisance, as ordered, that the matter may be referred take all necessary action to demolish and remove sa	sance, and should the owner(s) fail to abared to the Department of Engineering which	te the
	Moved	ed byto adopt.	
	FORM APPROVED:  Jessica D. Spoden, Assistant City Attorney		

COUNCIL ACTION	YEAS	NAYS	PASS	ABSENT
COWNIE				
BOESEN				
COLEMAN				
GATTO				
GRAY				
MANDELBAUM				
WESTERGAARD				
TOTAL			31	
MOTION CARRIED			AP	PROVED

## **CERTIFICATE**

I, DIANE RAUH, City Clerk of said City hereby certify that at a meeting of the City Council of said City of Des Moines, held on the above date, among other proceedings the above was adopted.

IN WITNESS WHEREOF, I have hereunto set my hand and affixed my seal the day and year first above written.

707393	City Cle	-1
Mayor	City Cle	11/
TILLE Y OF		

top

1816 Francis Ave 55F




top

1816 Francis Ave 55F



1816 Francis Ave



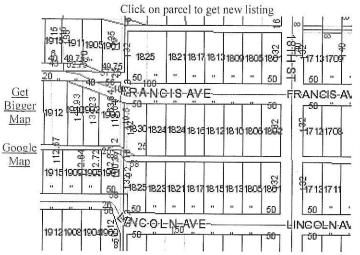


# Polk County Assessor 🔚



[ Home ] [ General Query ] [ Legal Query ] [ HomeOwner Query ] [ Book/Page Query ] [ Commercial Query ] [ Res Sales Query ] [Comm Sales Query] [Help]

District/Parcel	GeoParcel	Мар	Nbhd	Jurisdiction	Status	
080/04714-000-000	7924-33-227-023	0174	DM73/Z	DES MOINES	ACTIVE	
School District Tax Increment Finance District		Bond/Fire/Sewer/Cemetery				
1/Des Moines						
Street Address			City State	Zipcode		
1816 FRANCIS	DES MOINES IA 50314					





#### Mailing Address

JIM OMUNDSON

2209 MARTIN LUTHER KING JR PKWY

DES MOINES, IA 50314-1540

### Legal Description

#### LOT 5 BLK 3 NORWOOD PARK ADDITION TO NORTH DES MOINES

<u>Ownership</u>	Name	Recorded	Book/Page	RevStamps
Title Holder #1	OMUNDSON, JIM	2001-01-16	8681/821	

Assessment	Class	Kind	Land	Bldg	AgBd	Total
Current	Residential	Full	7,000	36,200	0	43,200
	Estimate Taxes	Polk County Trea	surer Tax Inform	ation Pay Taxe:	3	


Zoning	Description	SF	Assessor Zoning
R1-60	One Family, Low Density Residential District		Residential
*Condition	Docket no <u>14361</u>		

Source: City of Des Moines Community Development Published: 2012-03-20 Contact: Planning and Urban Design 515 283-4182

Land					
SQUARE FEET	6,600	FRONTAGE	50.0	DEPTH	132.0
ACRES	0.152	SHAPE	RC/Rectangle	TOPOGRAPHY	N/Normal

Residence # 1					
OCCUPANCY	CV/Conversion	RESID TYPE	S2/2 Stories	BLDG STYLE	CV/Conventional
YEAR BUILT	1951	# FAMILIES	2	GRADE	4
GRADE ADJUST	+00	CONDITION	PR/Poor	TSFLA	1,536
MAIN LV AREA	768	UPPR LV AREA	768	BSMT AREA	768
ENCL PORCH	32	FOUNDATION	C/Concrete Block	EXT WALL TYP	MS/Hardboard
ROOF TYPE	GB/Gable	ROOF MATERL	A/Asphalt Shingle	HEATING	A/Gas Forced Air
AIR COND	0	BATHROOMS	2	TOILET ROOMS	1
XTRA FIXTURE	1	BEDROOMS	4	ROOMS	8





Seller	Buyer	Sale Date	Sale Price	Instrument	Book/Page
UNKNOWN	OMUNDSON, JIM	1988-08-23	5,000	D/Deed	5981/170

Year Type		Status Application		Permit/Pickup Description
2012	U/Pickup	CA/Cancel	2010-12-28	RV/CHECK CONDITION
2011	U/Pickup	PR/Partial	2010-12-28	RV/CHECK CONDITION
2011	P/Permit	CP/Complete	2010-09-15	RM/GARAGE

<u>Type</u>	Class	Kind	Land	Bldg	AgBd	Total
Assessment Roll	Residential	Full	7,000	36,200	0	43,200
Assessment Roll	Residential	Full	6,700	36,200	0	42,900
Assessment Roll	Residential	Full	6,800	40,000	0	46,800
Assessment Roll	Residential	Full	8,100	48,500	0	56,600
Assessment Roll	Residential	Full	8,700	82,000	0	90,700
	Assessment Roll Assessment Roll Assessment Roll Assessment Roll	Assessment Roll Residential  Assessment Roll Residential  Assessment Roll Residential  Assessment Roll Residential	Assessment Roll Residential Full  Assessment Roll Residential Full  Assessment Roll Residential Full  Assessment Roll Residential Full  Assessment Roll Residential Full	Assessment Roll Residential Full 7,000  Assessment Roll Residential Full 6,700  Assessment Roll Residential Full 6,800  Assessment Roll Residential Full 8,100	Assessment Roll         Residential         Full         7,000         36,200           Assessment Roll         Residential         Full         6,700         36,200           Assessment Roll         Residential         Full         6,800         40,000           Assessment Roll         Residential         Full         8,100         48,500	Assessment Roll         Residential         Full         7,000         36,200         0           Assessment Roll         Residential         Full         6,700         36,200         0           Assessment Roll         Residential         Full         6,800         40,000         0           Assessment Roll         Residential         Full         8,100         48,500         0

2007	Assessment Roll	Residential	Full	8,300	78,600	0	86,900
2005	Assessment Roll	Residential	Full	5,700	73,000	0	78,700
2003	Assessment Roll	Residential	Full	4,860	62,520	0	67,380
2001	Assessment Roll	Residential	Full	5,580	54,220	0	59,800
1999	Assessment Roll	Residential	Full	4,350	29,460	0	33,810
1997	Assessment Roll	Residential	Full	3,770	25,550	0	29,320
1995	Assessment Roll	Residential	Full	3,420	23,160	0	26,580
1989	Assessment Roll	Residential	Full	2,960	20,040	0	23,000

# email this page

Room 195, 111 Court Avenue, Des Moines, IA 50309 Phone 515 286-3140 / Fax 515 286-3386 polkweb@assess.co.polk.ta.us



# PUBLIC NUISANCE NOTICE OF INSPECTION NEIGHBORHOOD INSPECTION DIVISION COMMUNITY DEVELOPMENT DEPARTMENT CITY OF DES MOINES, IOWA



DATE OF NOTICE: March 7, 2018

DATE OF INSPECTION:

March 01, 2018

CASE NUMBER:

COD2018-01393

PROPERTY ADDRESS:

1816 FRANCIS AVE

**LEGAL DESCRIPTION:** 

LOT 5 BLK 3 NORWOOD PARK ADDITION TO NORTH DES MOINES

JIM OMUNDSON
Title Holder
2209 MARTIN LUTHER KING JR PKW
DES MOINES IA 50314-1540

An inspection of the referenced property was conducted for its conformance to the Municipal Code of the City of Des Moines. It has been determined from that inspection that the dwelling currently constitutes not only a menace to health and safety, but is also a public nuisance. Accordingly, the dwelling will be placarded as unfit for human habitation pursuant to the Municipal Code of the City of Des Moines and the Code of Iowa.

If not occupied at the present time, the dwelling is to remain vacant and unoccupied until occupancy is authorized by this office. If the dwelling is occupied, it must be vacated immediately. If procedures to vacate the premises are not undertaken immediately upon receipt of this notice, and in no case later than seven (7) days, the City will issue a Municipal Infraction in accordance with Section 60-192 and 60-191 pursuant to the Municipal code of the City of Des Moines. Additionally, if the property had a Certificate of Inspection, it is hereby revoked.

Attached is a listing of the violations existing on the date of the inspection and a recommendation as to the remedial action required to correct such violations. The violations noted must be corrected within 30 days from date of notice. Failure to correct these violations will result in a request to the City Council, sitting as the Board of Health, to approve legal action. As a result of this public nuisance action there will be costs incurred by the City. Costs will be billed out when the nuisance has been abated. Failure to pay the costs will result in collection by assessment to the property or personal judgment.

ALL ELECTRICAL, MECHANICAL, PLUMBING, AND STRUCTURAL COMPONETS IN NEED OF REPLACEMENT OR REPAIR, ARE TO BE BROUGHT TO MINIMUM CODE REQUIREMENTS WITH NECESSARY PERMITS AS REQUIRED TO MEET CITY CODES.

Appropriate building permits may be required for those violations noted in the "Special Requirements" section on the notice. Should you have questions regarding permits, contact the Permit and Development Center at (515) 283-4200. All work performed by a contractor or you must be completed in a workmanlike manner. If you plan to renovate the structure and it has been vacant for a period in excess of one year, there may be zoning issues, which will affect the proposed use of the structure and/or real estate. Please contact the Development Zoning Division at (515) 283-4207 to determine what the legal use for the structure and/or the real estate is prior to commencement of any renovation.

If you believe the building is beyond repair and decide to remove it, all debris must be removed from the property and the basement excavation if any, filled in the manner required by the City. You are encouraged to arrange for this demolition yourself; however a demolition permit must be obtained from the Building Department. In the event you are unable to arrange for demolition, you may sign a waiver voluntarily authorizing the City to do so. However, the City may take a personal judgment against you for the costs of removal.

If you no longer own the property, notify us in writing of the name, address, and telephone number of the new owner. A copy of the real estate contract or deed, if it has not been recorded at the County Recorder's Office, shall likewise be furnished to the Neighborhood Inspection Division.

Should you have any questions, feel free to call. I can usually be reached between 8:00am and 9:00am, Monday through Friday.

Neighborhood Inspection Division

(515) 283-4208 Matthew Stock

Nid Inspector

DATE MAILED: 3/7/2018 MAILED BY: MWS

## Areas that need attention: 1816 FRANCIS AVE

**Defect:** In disrepair Component: **Exterior Walls** Requirement: **Engineering Report Location:** Main Structure **Comments:** Large Hole, Beams Damaged by Elements Component: Roof **Defect:** In disrepair Requirement: **Engineering Report Location:** Main Structure Comments: Missing large section, Damaged Trusses **Defect:** In disrepair Component: Electrical Service Requirement: **Electrical Permit Location:** Main Structure Comments: Plumbing System Defect: In disrepair Component: Requirement: Plumbing Permit **Location:** Main Structure **Comments:** In disrepair **Defect:** Component: Mechanical System Requirement: Mechanical Permit **Location:** Main Structure **Comments:** Component: Stairs/Stoop **Defect:** In disrepair Requirement: **Building Permit Location:** Main Structure Comments: **Defect:** In disrepair Component: Foundation Requirement: **Engineering Report Location:** Main Structure **Comments:**