Roll Call Number	Agenda Item Number
	do
Date January 14, 2019	

SET HEARING FOR APPROVAL OF DOCUMENTS FOR VACATION OF A PORTION OF BRIDAL ROW RIGHT-OF-WAY LOCATED NORTH OF AND ADJOINING 1501 WOODLAND AVENUE AND CONVEYANCE TO HOYT SHERMAN PLACE FOUNDATION FOR \$3,175.00

WHEREAS, on December 3, 2018, by Roll Call No. 18-1989, the City Council of the City of Des Moines, Iowa voted to receive and file a recommendation from the Plan and Zoning Commission recommending approval of a request from Hoyt Sherman Place Foundation, owner of Hoyt Sherman Place located at 1501 Woodland Avenue, to vacate an irregular segment of Bridal Row right-of-way adjoining 1501 Woodland Avenue, Des Moines, Iowa, subject to the following conditions:

1. Reservation of any necessary easements for all existing utilities in place.

2. The provision by the owner of necessary public improvements for public street re-alignment and public sidewalks; and

WHEREAS, Hoyt Sherman Place Foundation, owner of 1501 Woodland Avenue, has offered to the City of Des Moines ("City") the purchase price of \$3,175.00 for the purchase of the irregular segment of Bridal Row right-of-way lying north of and adjoining 1501 Woodland Avenue (hereinafter "Property"), to allow for realignment of the driveway access to the adjoining parcel as part of a venue expansion and to facilitate pedestrian access to the property from Bridal Row, which price reflects the fair market value of the Property as determined by the City's Real Estate Division; and

WHEREAS, the City has no known current or anticipated public need for the Property proposed to be sold, subject to reservation of easements therein and the provision by the owner of necessary public improvements for public street re-alignment and public sidewalks, and the City will not be inconvenienced by the vacation and sale of said Property.

NOW, THEREFORE, BE IT RESOLVED by the City Council of the City of Des Moines, Iowa:

1. That the City Council of the City of Des Moines, Iowa, shall consider adoption of an ordinance permanently vacating the irregular segment of Bridal Row right-of-way lying north of and adjoining 1501 Woodland Avenue, Des Moines, Iowa legally described as follows:

A PART OF BRIDAL ROW RIGHT OF WAY LYING EAST OF AND ADJOINING THE EAST LINE OF LOT 8 OF SHERMAN PLACE, AN OFFICIAL PLAT, IN THE CITY OF DES MOINES, POLK COUNTY IOWA, AND MORE PARTICULARLY DESCRIBED AS FOLLOWS: BEGINNING AT THE NORTHEAST CORNER OF LOT 7, SAID SHERMAN PLACE; THENCE NORTH 00°23'01" WEST ALONG SAID EAST LINE, 44.00 FEET TO THE SOUTHEAST CORNER OF THE NORTH 6.00 FEET OF SAID LOT 8; THENCE SOUTH 45°32'54" EAST, 62.05 FEET TO THE EASTERLY EXTENSION OF THE NORTH LINE OF SAID LOT 7; THENCE SOUTH 89°17'12" WEST ALONG SAID EASTERLY EXTENSION OF THE NORTH LINE, 44.00 FEET TO THE POINT OF BEGINNING AND CONTAINING 0.02 ACRES (968 SQUARE FEET).

2. The City Council of the City of Des Moines, Iowa, further proposes to sell the vacated street right-of-way, as legally described and to the grantees and for the consideration identified below, subject

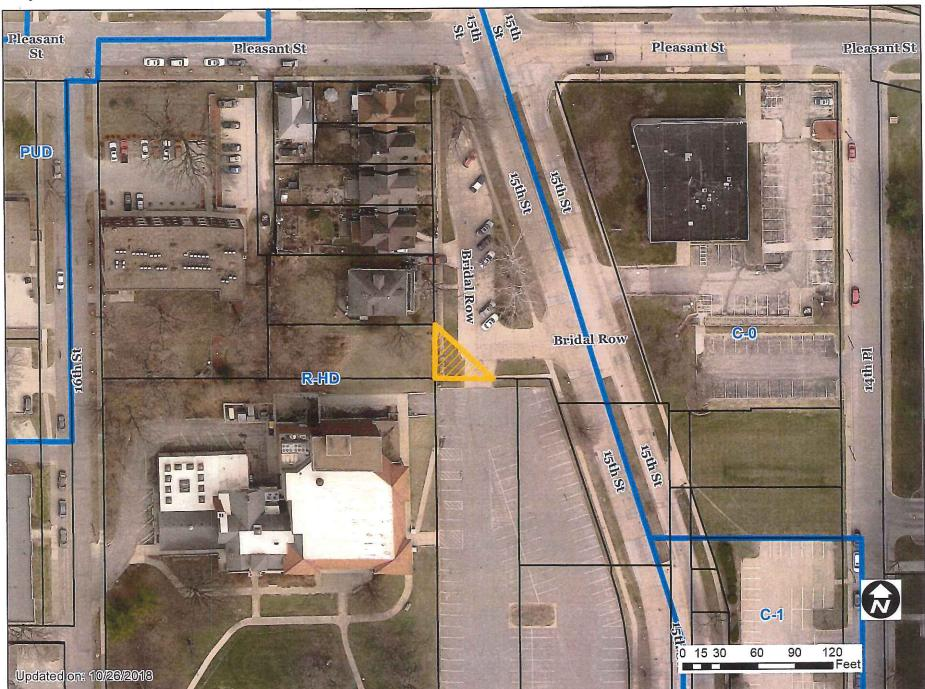
Roll Call N	umbe	r 			Agenda Item Number
Date January	14, 20	19			
					erein and further subject to the provision by the owner of street re-alignment and public sidewalks:
Grantee: Ho	vt Shei	man Pl	ace Fo	undation	
Consideration					
Legal Descr ADJ CITY	iption: OININO	A PAR THE E ES MOI	ASTL	INE OF LO	D BRIDAL ROW RIGHT OF WAY LYING EAST OF AND OT 8 OF SHERMAN PLACE, AN OFFICIAL PLAT, IN THE JNTY IOWA, AND MORE PARTICULARLY DESCRIBED
BEG NOR COR FEE' SOU	INNING TH 00° NER O I TO T TH 89°	G AT THE N F THE N HE EAS 17'12" W	WEST ORTH STERL VEST A	ALONG 16.00 FEE Y EXTEN LONG SA	CORNER OF LOT 7, SAID SHERMAN PLACE; THENCE SAID EAST LINE, 44.00 FEET TO THE SOUTHEAST TOF SAID LOT 8; THENCE SOUTH 45°32'54" EAST, 62.05 ISSION OF THE NORTH LINE OF SAID LOT 7; THENCE AID EASTERLY EXTENSION OF THE NORTH LINE, 44.00 NG AND CONTAINING 0.02 ACRES (968 SQUARE FEET).
conveyance	of suc 2019, s	h irreg aid mee	ular se eting to	egment of be held a	which the adoption of said ordinance and the sale and E Bridal Row right-of-way is to be considered shall be at 5:00 p.m., in the City Council Chamber, City Hall, 400
			0.00		nd directed to publish notice of said proposal in the form 2.3 of the Iowa Code.
5. Non-project - EG064090		l land s	ale pro	ceeds are	used to support general operating budget expenses: Org
		Mov	ed by		to adopt.
APPROVED AS Lisa A. Wieland	200	an	L ty Atto	orney	
COUNCIL ACTION	YEAS	NAYS	PASS	ABSENT	CERTIFICATE
COWNIE					I DIANE DAINE CHE CLERK CHARLES CONTROL
BOESEN	-			-	I, DIANE RAUH, City Clerk of said City hereby certify that at a meeting of the City Council o
GATTO			-		said City of Des Moines, held on the above date
GRAY					among other proceedings the above was adopted
MANDELBAUM					IN WITNESS WHEREOF, I have hereunto set my
WESTERGAARD					hand and affixed my seal the day and year firs above written.
TOTAL					above withen.

APPROVED


Mayor

MOTION CARRIED

____ City Clerk









November 28, 2018

Date Tayl O	14,2019
Agenda Item_	701.
Roll Call #	

Honorable Mayor and City Council City of Des Moines, Iowa

Members:

Communication from the City Plan and Zoning Commission advising that at their November 15, 2018 meeting, the following action was taken regarding a request from Hoyt Sherman Place Foundation (owner), 1501 Woodland Avenue, represented by Robert Warren (officer) for vacation of an irregular segment of Bridal Row adjoining the subject property.

COMMISSION RECOMMENDATION:

After public hearing, the members voted 10-0-1 as follows:

Commission Action:	Yes	Nays	Pass	Absent
Francis Boggus	Χ	•		
Dory Briles	X			
Chris Cutler	X			
David Courard-Hauri	X			
Jacqueline Easley	Χ			
Jann Freed				X
John "Jack" Hilmes	Χ			
Lisa Howard				X
Carolyn Jenison				X
Greg Jones	Χ			
William Page	X			
Mike Simonson			X	
Rocky Sposato				X
Steve Wallace	Χ			
Greg Wattier	Χ			

TO RECOMMEND APPROVAL of the requested vacation of ROW, subject to the following conditions:

- 1. Reservation of easements for all public utilities in place.
- 2. Provision of necessary public improvements for public street re-alignment and public sidewalks.

(11-2018-1.23)

Written Responses

1 in Favor

0 in opposition

RECOMMENDATION TO THE P&Z COMMISSION

Staff recommends approval of the requested vacation of ROW, subject to the following conditions:

- 1. Reservation of easements for all public utilities in place.
- 2. Provision of necessary public improvements for public street re-alignment and public sidewalks.

STAFF REPORT TO THE PLANNING COMMISSION

I. GENERAL INFORMATION

- 1. Purpose of Request: The owner is in the process of expanding the venue to provide a larger back-of-stage area, including scenery loft, green room, and loading area. The proposed vacation would allow realignment of the driveway access to the the off-street parking lot and loading area to maximize this expansion. This will also facilitate pedestrian access to the site from Bridal Row.
- 2. Size of Site: Approximately 968 square feet of Right-Of-Way (ROW).
- 3. Existing Zoning (site): "R-HD" Residential Historic District, "D-O" Downtown Overlay District, "GGP" Gambling Games Prohibition Overlay District, and "FSO" Freestanding Sign Overlay District.
- 4. Existing Land Use (site): The adjoining parcel is occupied by the Hoyt Sherman Place auditorium and also serves as offices, meeting space, and a museum curated by the foundation.

5. Adjacent Land Use and Zoning:

North – "R-HD"; Uses are single-family dwellings.

South – "R-HD"; Use is surface parking and loading for Hoyt Sherman Place.

East – "C-0" & "C-1"; Use is Unity Point Iowa Methodist Medical Center and Blank Children's Hospital.

West – "R-HD"; Use is vacant land.

- **6. General Neighborhood/Area Land Uses:** The site is located in the western portion of the downtown. The area contains a mix of institutional, office, retail and residential uses.
- 7. Applicable Recognized Neighborhood(s): The subject property is in the Sherman Hill Neighborhood. This neighborhood was notified of the Commission meeting by mailing of the Preliminary Agenda on October 26, 2018. Additionally, separate notifications of the



hearing for this specific item were mailed on November 5, 2018 (10 days prior to the hearing) to the Downtown Des Moines Neighborhood Association. A final agenda was mailed on November 9, 2018.

All agendas and notices are mailed to the primary contact(s) designated by the recognized neighborhood association to the City of Des Moines Neighborhood Development Division. The Sherman Hill Association notices were mailed to David Schlarmann, 1503 Center Street, Des Moines, IA 50314.

8. Relevant Zoning History: On July 26, 2004, by Ordinance No. 14,361, the City Council rezoned the subject property with the "GGP" Gambling Games Prohibition Overlay District. On November 7, 2011, by Ordinance No. 15,060, the City Council rezoned the subject property with the "D-O" Downtown Overlay District.

On September 19, 2018 by Docket No. 20-2019-5.11, the Historic District Commission issued a Certificate of Appropriateness to allow the applicant to complete the following exterior improvements to Hoyt Sherman Place:

- a) Construction of a 3-story addition to the north side of the auditorium.
- b) Construction of a 1-story addition to the east side of the building.
- c) Construction of a cooler and panty addition to the east of the kitchen space along the north façade.
- d) Construction of a retaining wall along the perimeter of the northwest parking lot and a sidewalk connection to the rear of the north addition.
- e) Replacement of the sidewalk in the northeast portion of the site.
- f) Construction of a ramp along the east perimeter of the building.
- 9. PlanDSM Land Use Plan Designation: The subject property and rights-of-way are designated as "Downtown Mixed Use" on the Future Land Use Map. The Plan describes this category as an "area that allows mixed-use, high-density residential uses, and compact combinations of pedestrian-oriented retail, office, residential, and parking in downtown. Should include active uses (e.g. retail) on ground floor, particularly at key intersections."
- 10. Applicable Regulations: The Commission, considering the criteria set forth in Chapter 18B of the Iowa Code, reviews all proposals to vacate land dedicated for a specific public purpose, such as for streets and parks, to determine whether the land is still needed for such purpose or may be released (vacated) for other use. The recommendation of the Commission is forwarded to the City Council.

II. ADDITIONAL APPLICABLE INFORMATION

1. Utilities: Des Moines Water Works has identified a 6-inch water main passing through the requested ROW. This main also continues south through the existing parking lot connecting into a main in Woodland Avenue and continues north through Bridal Row connecting into a main in Pleasant Street. It would be necessary to reserve an easement for this water main as part of any vacation of the ROW.

2. Street System/Access: The proposed vacation would involve the improvement of Bridal Row and the driveway access onto the public street from the off-street parking lot and loading area. In addition, the pedestrian walk between the venue and Bridal Row would be made accessible. Traffic Engineering Staff support the improvements.

SUMMARY OF DISCUSSION

<u>Jacqueline Easley</u> asked if anyone was present to speak on this item. None were present or requested to speak.

COMMISSION ACTION:

<u>John "Jack" Hilmes</u> made a motion for approval of the requested vacation of ROW, subject to the following conditions:

- 1. Reservation of easements for all public utilities in place.
- 2. Provision of necessary public improvements for public street re-alignment and public sidewalks.

Motion passed: 10-0-1 (Mike Simonson abstained)

Respectfully submitted,

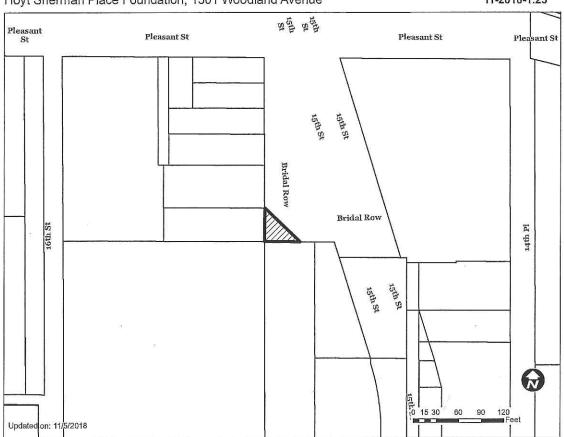
Michael Ludwig, AICP Planning Administrator

MGL:tjh Attachments

Hoyt Sherman Place Foundation (owner), 1501 Woodland Avenue, represented File# by Robert Warren (officer). 11-2018-1.23 Vacation of an irregular segment of Bridal Row adjoining the subject property. Description of Action PlanDSM Future Land Use Current: Neighborhood Mixed Use. Proposed: N/A. **Mobilizing Tomorrow** No planned improvements. Transportation Plan "R-HD" Residential Historic District, "GGP" Gambling Game Prohibition Overlay District, "D-O" Downtown Overlay District, "FSO" Freestanding Signs Overlay **Current Zoning District** District. **Proposed Zoning District** N/A. % Opposition **Consent Card Responses** In Favor Not In Favor Undetermined Subject Property 1 Outside Area (200 feet) Required 6/7 Vote of Plan and Zoning X Yes Approval **Commission Action** the City Council Denial No X

Hoyt Sherman Place Foundation, 1501 Woodland Avenue

11-2018-1.23



1 inch = 74 feet

÷.		11-2018-1.23 Date 11-8-18
		(Circle One) RECEIVED Print Name Ric Frambach COMMUNITY DEVELOPMENT Signature
		NOV 1 8 2018 Address 682 3 videl Row DM. Reason for opposing or approving this request may be listed below:
3 ₀		Foundation 2 support of
e e		
g = 50 = 10 = 10 = 10 = 10 = 10 = 10 = 10	S	

e de la companya de l