R	oll Call	l Number	
Date	May 4	, 2020	

Agenda Ito	em Nui	nber
	51	/

HOLD HEARING TO REVIEW THE ANTICIPATED ENVIRONMENTAL IMPACT OF THE WESTERN INGERSOLL SEWER SEPARATION PROJECT, AND TO MAKE THE ENVIRONMENTAL INFORMATION DOCUMENT AVAILABLE

WHEREAS, the City of Des Moines developed a Long Term Control Plan (hereinafter "Plan") to eliminate combined sewer overflows as submitted to the Iowa Department of Natural Resources (IDNR) in compliance with the current National Pollutant Discharge Elimination System (NPDES) permit for the operation of Wastewater Collection System and the Consent Decree with the IDNR dated April 28, 2010; and

WHEREAS, the Western Ingersoll Sewer Separation Project (hereinafter "Project") was developed as part of said Plan and includes the removal of storm water intakes, catch basins, and inlets from the combined sewer system within the project area; and

WHEREAS, the Project area is located west of downtown Des Moines and is bounded by University Avenue on the north, 44th Street on the west, Grand Avenue on the south, and 31st Street on the east; and

WHEREAS, the City anticipates applying with the State of Iowa Clean Water State Revolving Fund loan program to fund the Project in part; and

WHEREAS, pursuant to the requirements of the State of Iowa Clean Water State Revolving Fund loan program, before the City can proceed with the Project, the City must hold a public hearing to inform area residents of the proposed Project, to discuss the potential environmental impact of the proposed Project to the community as determined by the State's Department of Natural Resources (DNR) Environmental Review, to discuss the City's facility plan for the Project, and to address area residents' concerns, if any, with the Project.

WHEREAS, on March 23, 2020, by Roll Call No. 20-0522, it was duly resolved by the City Council of the City of Des Moines, Iowa, that the public hearing be set on May 4, 2020, at 5:00 p.m., in the City Council Chambers.

NOW, THEREFORE, BE IT RESOLVED by the City Council of the City of Des Moines, Iowa, that:

1. That all objections and endorsements having been fully reviewed and considered, the hearing to inform area residents of the proposed Project, to discuss the potential environmental impact of the proposed Project to the community as determined by the State's Department of Natural Resources (DNR) Environmental Review, and to address area residents' concerns, if any, with the Project, is hereby concluded and the public hearing is closed.

Roll Call Number	Agenda Item Number
Date May 4, 2020	
 That the Mayor is authorized and directed to sign the Environment Into Document (EID), and the City Clerk is authorized and directed to attest signature. (Council Letter Number 20 202 ttached) 	
Activity ID 01-2020-007	
Moved by to adopt.	
FORM APPROVED: /s/ Kathleen Vanderpool Deputy City Attorney	

COUNCIL ACTION	YEAS	NAYS	PASS	ABSENT
COWNIE				
BOESEN				
GATTO				
GRAY				
MANDELBAUM				
VOSS				
WESTERGAARD				
TOTAL				
MOTION CARRIED		APP	ROVED	

_ Mayor

CERTIFICATE

I, P. Kay Cmelik, City Clerk of said City hereby certify that at a meeting of the City Council of said City of Des Moines, held on the above date, among other proceedings the above was adopted.

IN WITNESS WHEREOF, I have hereunto set my hand and affixed my seal the day and year first above written.

City Clerk
City Cierk

<u>Why You Should Read This</u>: The document below reviews the environmental impact likely from a project. This project is planned to be federally funded through your tax dollars; therefore, you are entitled to take part in its review. If you have concerns about the environmental impact of this project, raise them now. We encourage public input in this decision making process.



IOWA STATE REVOLVING FUND ENVIRONMENTAL INFORMATION DOCUMENT

PROJECT IDENTIFICATION

Applicant: City of Des Moines

County: Polk State: Iowa **SRF Number:** CS1920944 01

Iowa DNR Project Number: CS1920944 01

COMMUNITY DESCRIPTION

Location: The City of Des Moines is located in Polk County, lowa approximately 115 miles west of Iowa City, Iowa and 40 miles south of Ames, Iowa.

Population: The population of Des Moines according to the 2010 US Census was 203,433. The population is expected to remain stable.

Current Waste Collection System: The Ingersoll Run Combined Sewer was constructed in the early 1900s. The Ingersoll Run started at the CSO structure on High Street near 22nd Street and followed the alignment of the former "Ingersoll Run" westerly to about 35th Street. From that point the primary combined sewer continued northwesterly crossing I-235 at approximately 41st Street and continuing north on 42nd Street. The capacity of the Ingersoll Run decreases as the sewer extends westerly. The largest capacity reaches of the Ingersoll Run are located east of 35th Street in the former defined creek area. The capacity of the sewer decreases rapidly as the sewer extends northwesterly toward 42nd Street. The existing Ingersoll Run Combined Sewer in the area from 35th Street north of Ingersoll to 41st and Pleasant is located in an area where there are no existing storm sewers.

PROJECT DESCRIPTION

Purpose: The purpose of this project is to achieve the separation of the western part of the Ingersoll Run basin to allow the City of Des Moines and the Wastewater Reclamation Authority to eliminate the Ingersoll Run Combined Sewer Overflow (CSO 020) by the required date of December 31, 2023.

Proposed Improvements: The proposed project includes construction of separate storm sewer projects designed to remove intakes from the combined sewer system. The excavation for each intake will be 5'-10' in width. The project includes construction of approximately 21,400 linear feet of main line storm sewer as well as a number of smaller storm sewer cross runs to various intakes. The size of the storm sewer construction ranges from 15-inch diameter to 60-inch diameter. The majority of the storm sewer will be constructed at depths ranging from 4 to 7 feet. However, some areas of construction as deep as 12 to 15 feet will be necessary where the storm sewer crosses through slightly elevated areas. The majority of the construction will be open cut excavation. Tunneled construction will be used only where utility conflicts would mandate. In most areas, the sewer trench will range from 5 to approximately 10 feet in width. Along Ingersoll Avenue from 35th Street to 39th Street and 39th Street from Ingersoll Avenue to Woodland Avenue, the excavation width will be in the range of 15 feet to 20 feet.

Receiving Stream: This sewer is tributary to the Walnut Street Combined Sewer that eventually connects to the WRA Des Moines River Outfall and New Main Outfall. The Des Moines and Raccoon Rivers are classified as A1, B(WW1), and HH.

Class A1 waters are primary contact recreational use waters in which recreational or other uses may result in prolonged and direct contact with the water, involving considerable risks of ingesting water in quantities sufficient to pose a health hazard. Waters designated Class B(WW1) are those in which temperature, flow and other habitat characteristics are suitable to maintain warm water game fish populations along with a resident aquatic community that includes a variety of native nongame fish and invertebrates species. Waters designated Class HH are those in which fish are routinely harvested for human consumption or waters both designated as a drinking water supply and in which fish are routinely harvested for human consumption.

ALTERNATIVES CONSIDERED

Alternatives Considered: This project is required to eliminate the combined sewer overflow at 22nd Street and High Street in order to comply with requirements of the City of Des Moines Long Term control Plan approved by DNR and consent decree dated April 28, 2010.

Reasons for Selection of Proposed Alternative: The goal of the Western Ingersoll Sewer Separation project is to achieve the separation of the western part of the Ingersoll Run basin to allow the City of Des Moines and the Wastewater Reclamation Authority to eliminate the Ingersoll Run Combined Sewer Overflow (CSO 020) by the required date of December 31, 2023. The project site was selected for the location of existing infrastructure and minimization of the impacts to the environment.

MEASURES TAKEN TO ASSESS IMPACT

Coordination and Documentation with Other Agencies and Special Interest Groups:

The following Federal, state and local agencies were asked to comment on the proposed project to better assess the potential impact to the environment:

U.S. Army Corps of Engineers

U.S. Fish and Wildlife Service

State Historical Society of Iowa (State Historical Preservation Office)

Iowa DNR Conservation and Recreation Division

Iowa DNR Water Resources Section

Citizen Band Potawatomi Indian Tribe

Flandreau Santee Sioux

Ho-Chunk Nation

Iowa Tribe of Kansas and Nebraska

Iowa Tribe of Oklahoma

Kickapoo Tribe in Kansas

Kickapoo Tribe of Oklahoma

Lower Sioux Indian Community Council

Miami Tribe of Oklahoma

Omaha Tribal Council

Osage Tribal Council

Otoe-Missouria Tribe

Pawnee Nation of Oklahoma

Peoria Tribe of Indians of Oklahoma

Ponca Tribe of Indians of Oklahoma

Ponca Tribe of Nebraska

Prairie Band Potawatomi Nation

Prairie Island Indian Community

Sac & Fox Nation of Mississippi in Iowa

Sac & Fox Nation of Missouri

Sac & Fox Nation of Oklahoma

Santee Sioux Nation

Shakopee Mdewakanton Sioux Community

Sisseton-Wahpeton Oyate

Spirit Lake Tribal Council

Three Affiliated Tribes Mandan, Hidatsa & Arikara Nations

Upper Sioux Tribe

Winnebago Tribal Council

Yankton Sioux Tribal Business and Claims Committee

Des Moines Historical Commission

No adverse comments were received from any agencies or general public. Conditions placed on the applicant by the above agencies in order to assure no significant impact are included in the Summary of Reasons for Concluding No Significant Impact section.

ENVIRONMENTAL IMPACT SUMMARY

Construction: Traffic patterns within the community may be disrupted and above normal noise levels in the vicinity of the construction equipment can be anticipated during construction and should be a temporary problem. Adverse environmental impacts on noise quality will be handled by limited hours of contractor work time during the day. Other adverse environmental effects from construction activities will be minimized by proper construction practices, inspection, prompt cleanup, and other appropriate measures. Areas temporarily disturbed by the construction will be restored. Solid wastes resulting from the construction project will be regularly cleared away with substantial efforts made to minimize inconvenience to area residents.

Care will be taken to maintain dirt to avoid erosion and runoff. The proposed project will disturb soils over an area greater than one acre; therefore, the applicant is required to obtain an NPDES General Permit Number 2 (for storm water discharge associated with construction activities) and abide by its terms. No significant impact to surface water quality, fish, shellfish, wildlife, or their natural habitats is expected.

Temporary air quality degradation may occur due to dust and fumes from construction equipment. The applicant shall take reasonable precautions to prevent the discharge of visible emissions of fugitive dusts beyond the lot line of the property during the proposed project (567 Iowa Administrative Code IAC 23.3(2)"c").

Historical/Archaeological: Various Native American tribes with an interest in the area and the Certified Local Government were provided information regarding the project. A Cultural Resources Desktop Evaluation of the proposed project area was completed by the Office of the State Archaeologist. Results from this investigation were submitted to the State Historical Preservation Office (SHPO) for review. The project will only proceed as planned if a determination of either "no historic properties affected" or "no adverse affect on historic properties" can be appropriately reached with or without mitigation.

However, if project activities uncover any item(s) that might be of archaeological, historical, or architectural interest, or if important new archaeological, historical, or architectural data should be encountered in the project APE, the applicant should make reasonable efforts to avoid further impacts to the property until an assessment can be made by an individual meeting the Secretary of the Interior's professional qualifications standards (36 CFR Part 61).

Environmental: According to the Iowa DNR Conservation and Recreation Division, the proposed project will not interfere with any State-owned parks, recreational areas or open spaces. The U.S. Army Corps of Engineers concurs that the project will not impact wetlands. The project will not impact any wild and scenic rivers as none exist within the State of Iowa. The U.S. Fish & Wildlife Service Section 7 Technical Assistance website consultation determined, and Iowa DNR Conservation and Recreation Division agree,

that the project will not impact threatened or endangered species or their habitats. However, if any State- or Federally-listed threatened or endangered species or communities are found during the planning or construction phases, additional studies and/or mitigation may be required. According to the Iowa DNR Water Resources Section, this project will not impact the 100-year floodplain. No adverse impacts are expected to result from this project, such as those to surface water quantity, or groundwater quality or quantity. No significant impact to surface water quality, fish, shellfish, wildlife, or their natural habitats is expected.

Land Use and Trends: The project will not displace population nor will it alter the character of existing residential areas. No significant farmlands will be impacted. This project should not impact population trends as the presence or absence of existing water/sewer infrastructure is unlikely to induce significant alterations in the population growth or distribution given the myriad of factors that influence development in this region. Similarly, this project is unlikely to induce significant alterations in the pattern and type of land use.

Irreversible and Irretrievable Commitment of Resources: Fuels, materials, and various forms of energy will be utilized during construction.

POSITIVE ENVIRONMENTAL EFFECTS TO BE REALIZED FROM THE PROPOSED PROJECT

This project will reduce the frequency of raw sewage discharge events to the environment which can pose not only a health and safety hazard to people, but also could be harmful to amphibians, fish, birds, and other wildlife.

SUMMARY OF REASONS FOR CONCLUDING NO SIGNIFICANT IMPACT

- The project will not significantly affect the pattern and type of land use (industrial, commercial, agricultural, recreational, residential) or growth and distribution of population.
- The project will not conflict with local, regional or State land use plans or policies.
- The project will not impact wetlands.
- The project will not affect threatened and endangered species or their habitats. If any State- or Federally-listed threatened or endangered species or communities are found during the planning or construction phases, additional studies and/or mitigation may be required.
- The project will not displace population, alter the character of existing residential areas, or convert significant farmlands to non-agricultural purposes.
- The project will not affect the 100-year flood plain.
- The project will not have effect on parklands, preserves, other public lands, or areas
 of recognized scenic or recreational value.

- A Cultural Resources Desktop Evaluation of the proposed project was completed.
 Results from this investigation were submitted to the State Historical Preservation
 Office for review. The project will only proceed as planned if a determination of
 either "no historic properties affected" or "no adverse affect on historic properties"
 can be appropriately reached with or without mitigation.
- The project will not have a significant adverse effect upon local ambient air quality provided the applicant takes reasonable precautions to prevent the discharge of visible emissions of fugitive dusts beyond the lot line of the property during the proposed project (567 IAC 23.3(2)"c").
- The project will not have a significant adverse effect upon local ambient noise levels, surface water quantity, groundwater quality or quantity, or water supply.
- No significant impact to surface water quality, fish, shellfish, wildlife, or their natural habitats is expected provided that an NPDES General Permit Number 2 (for storm water discharge associated with construction activities) is obtained and the terms of which are abided by.
- The project will not have a significant adverse effect upon local ambient noise levels.

accurate and complete to the best to my knowledge.		
Signature of the Mayor, City of Des Moines	Date	
Printed Name of the Mayor, City of Des Moines		

The project description, scope, and anticipated environmental impacts detailed above are

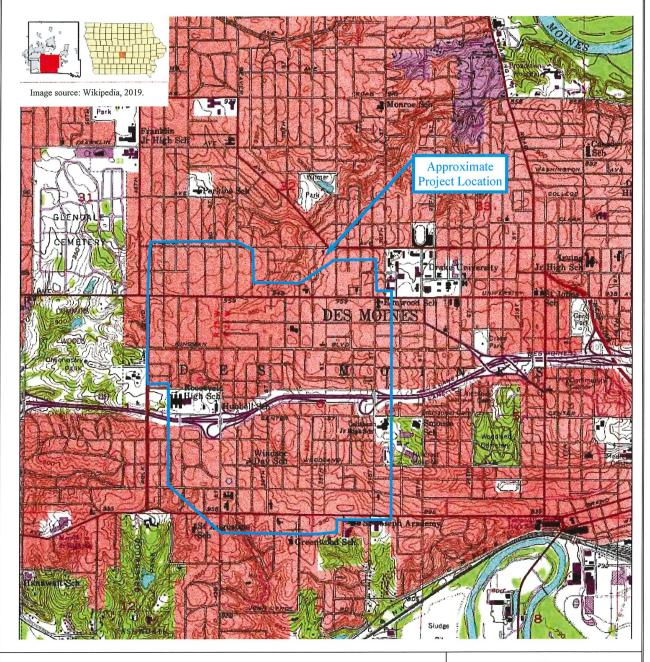
USGS 7.5 Minute Quadrangle: Des Moines SW Sections: 6, 7 Township: 78 N Range: 24 W Sections: 1, 2 Township: 78 N Range: 25 W Sections: 31, 32 Township: 79 N Range: 24 W

Date: 1976

Scale: 1 Inch = 2,000 Feet



North



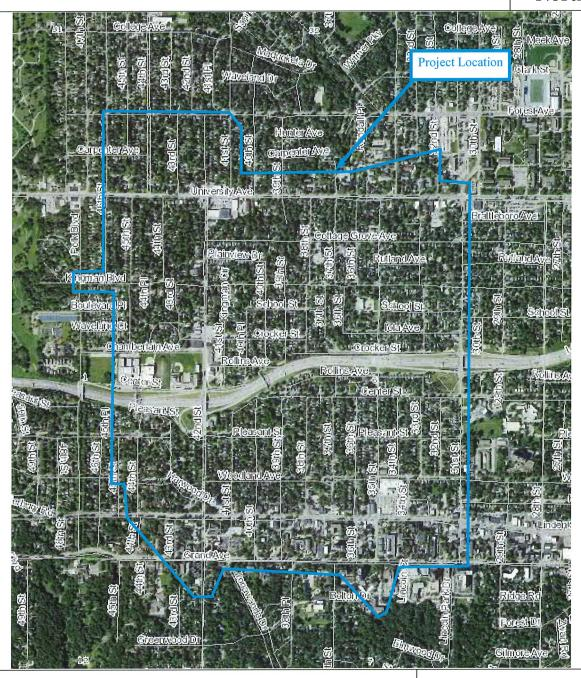
USGS Topographic Map

Des Moines West Ingersoll Run Sewer Separation Project Des Moines, Iowa





North



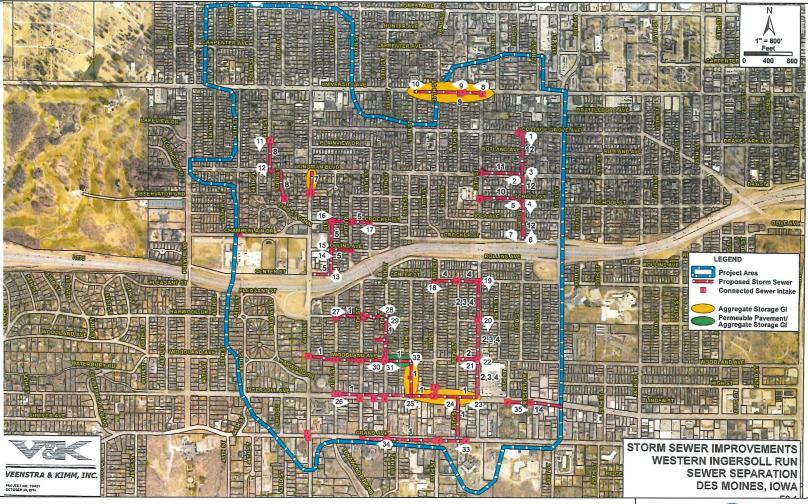
Aerial Photograph

Des Moines West Ingersoll Run Sewer Separation Project Des Moines, Iowa





North



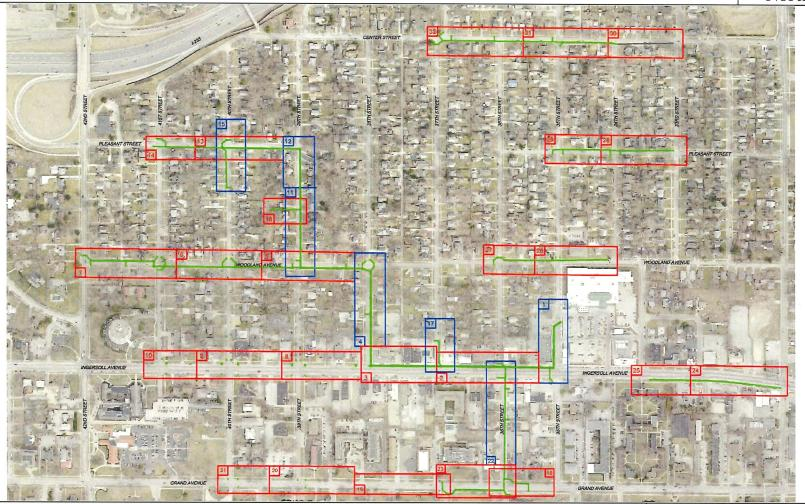
Site Sketch Overview

Des Moines West Ingersoll Run Sewer Separation Project Des Moines, Iowa





North

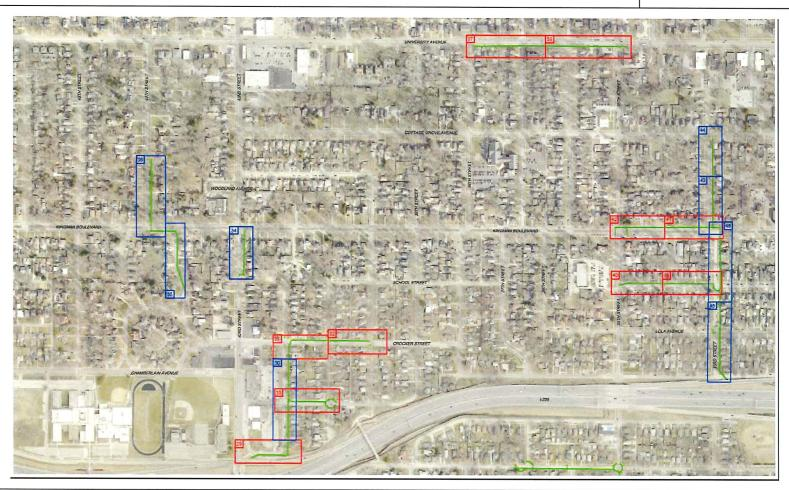


Site Sketch South Portion

Des Moines West Ingersoll Run Sewer Separation Project – South of I - 235 Project Area Des Moines, Iowa







Site Sketch North Portion

Des Moines West Ingersoll Run Sewer Separation Project – South of I - 235 Project Area Des Moines, Iowa

